Filling in the Missing Links: Expanding Networks to Job Centers



John Brazil, City of San Jose

Advancing Bicycling in the Capitol Region, 9-23-15



Overview

- Policy Background
- Bikeway Network Planning
- Projects: Road Diets & Parking Removal
- Bike Share Expansion
- Lessons Learned





City of San Jose

- 1,000,536 population
- 180 miles², 900 signals, 2400 road miles
- Flat topography
- Urban core, suburban outside core
- Ethnically Diverse
- Future Growth





City Policies


- Vision Zero San Jose: toward zero traffic deaths
- Bike Plan 2020: 5% trips by bike
- Green Vision: 500 mile bikeway network
- General Plan 2040: 15% trips by bike
- Protected Intersections: overrides LOS




Evolving Standards & Guidelines

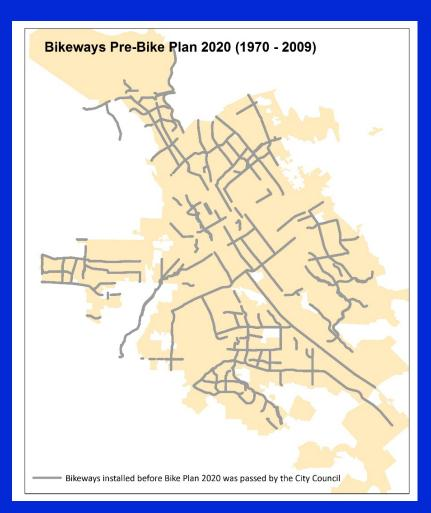
- Dutch CROW manual
- NACTO Urban Bikeway Design Guide
- Caltrans Class IV Bikeway

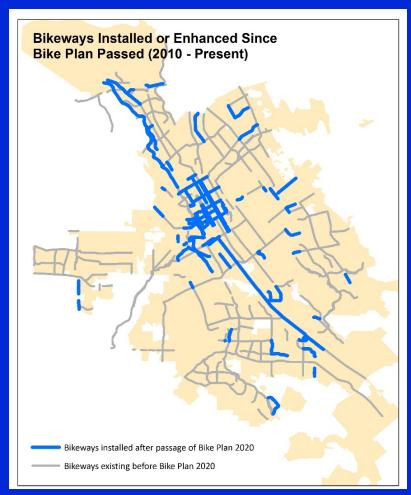






Bikeway Network



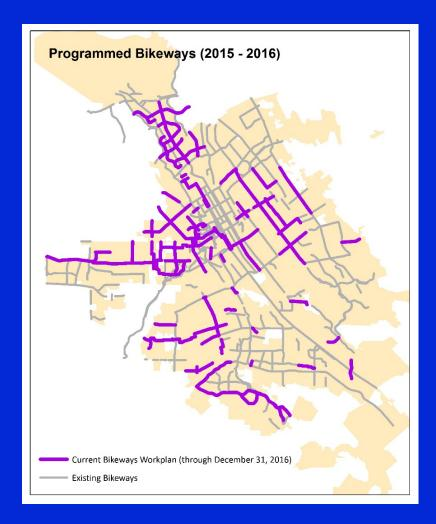


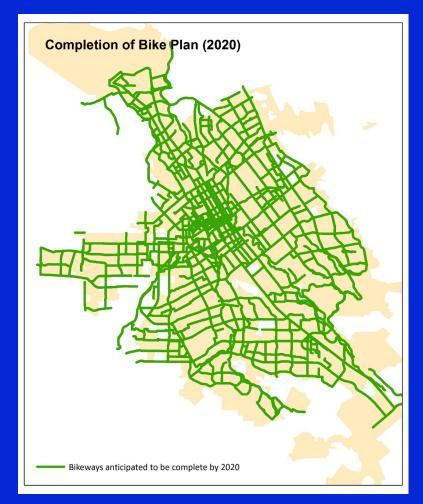
2009: 197 miles

Current: 236 miles CITY OF &



Bikeway Network



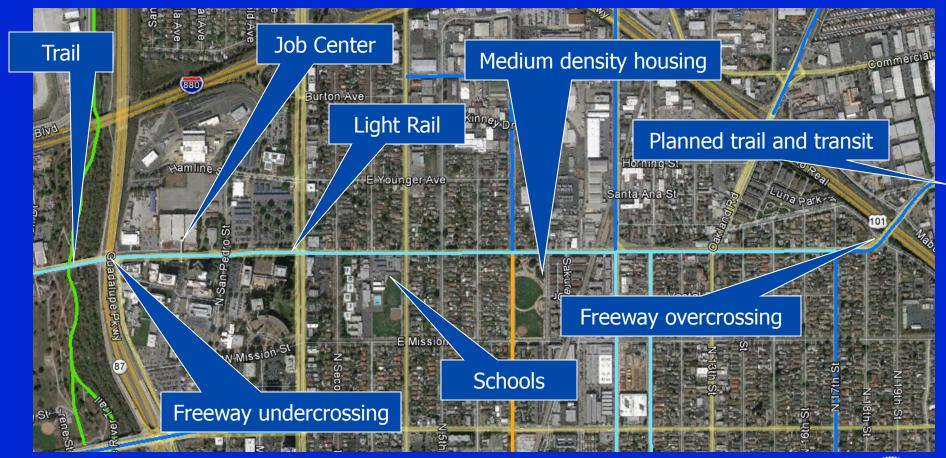


2016: 305 miles

2020: 400 miles



Hedding Street Road Diet





Hedding Street Road Diet





Hedding Street Road Diet







Monterey Road Parking Removal



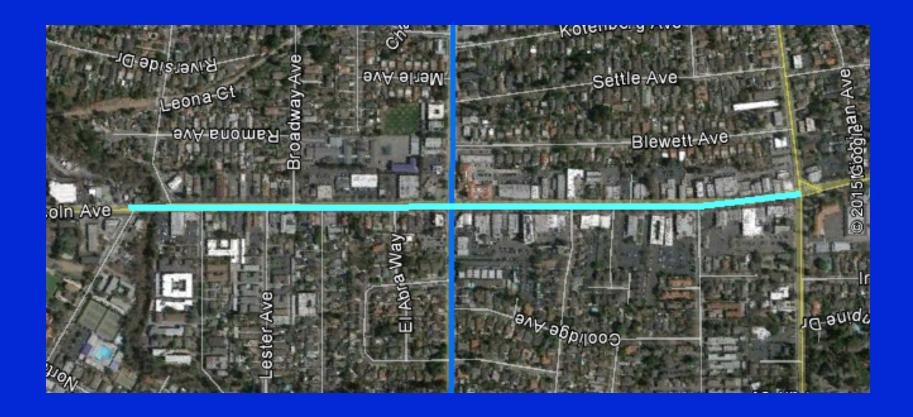


Monterey Road Parking Removal





Lincoln Avenue Road Diet





Lincoln Avenue Road Diet

Welcome to the official site of the Willow Glen Road Diet Working Group (RDWG)

The site is managed by the RDWG to provide information on the ongoing Road Diet Trial along Lincoln Avenue in Willow Glen.

Trial Period March 1, 2015 - May 31, 2015



Lincoln Avenue Road Diet







Environmental Analysis





Filling in the Missing Links: Expanding Networks to Job Centers



John Brazil, City of San Jose

Advancing Bicycling in the Capitol Region, 9-23-15

