

CivicSpark is a

Governor's Initiative administered by the Local Government Commission.

"Climate change is a global challenge that requires strong, sustained local action. This program gets young people into communities across California to help reduce emissions and boost energy efficiency."

Governor Jerry Brown



**Civic**Spark

# Why We Are Here

Our objective is to maximize the number of State dollars invested in the San Joaquin Valley.

Help determine urban forest program needs

Review existing inventories, policies and plans

Assist with CalFIRE Grant writing process Coordinate collaborative partnerships

Quantify the benefits of urban forestry

Assess the health of the existing urban forest and maintenance needs



## What is CalEnviroScreen 2.0

Office of Environmental Health Hazard Assessment (OEHHA)

California
Environmental
Protection Agency
(CalEPA)

California Communities
Environmental Health
Screening Tool
(CalEnviroScreen)

CalEnviroScreen is a screening tool used to identify disadvantaged communities, per Senate Bill (SB 535), for Cap-and-Trade program (AB 32) GHG Reduction Funds

2014-2015: \$832 million GHG reduction funds

\$200+ million must go to projects in disadvantaged communities

CalEPA designates that top 25% of census tract burden with multiple sources of pollution are considered disadvantage communities







The Office of Environmental Health Hazard Assessment (OEHHA), on behalf of the California Environme communities that are disproportionally burdened by multiple sources of poliution. Califf's has used the I

The tool was updated in October 2014 to include additional data along the US-Mexico border. Inform

Press Release - Calci A Finalizes Major Update of Environmental Health Screening Tool: CalcinvioScre

#### CalEnviroScreen 2.0 Report:

- California Communities Environmental Health Screening Tool Report (Californio Screen 2.0, update
- Summary of Major Changes in CalEnviroScreen 2.0 (Updated October 2014)
- Instrumento De Evaluación De La Salud Ambiental En Las Comunidades De California, Versión 2.
- Principales Cambios en CalEnviroScreen 2.0

#### CalEnviroScreen 2.0 Mapping Applications and Data:

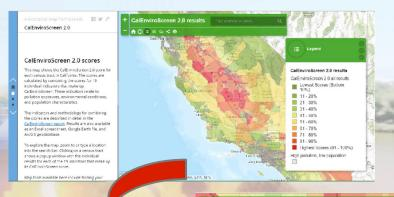
es updated October 201

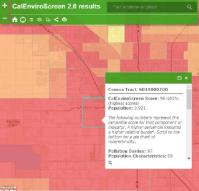
4 icon links to three maps of the overall CalEnviroScreen 2.0 scores, Poliution Burden scores, and





http://oehha.ca.gov/ei/ces2.html

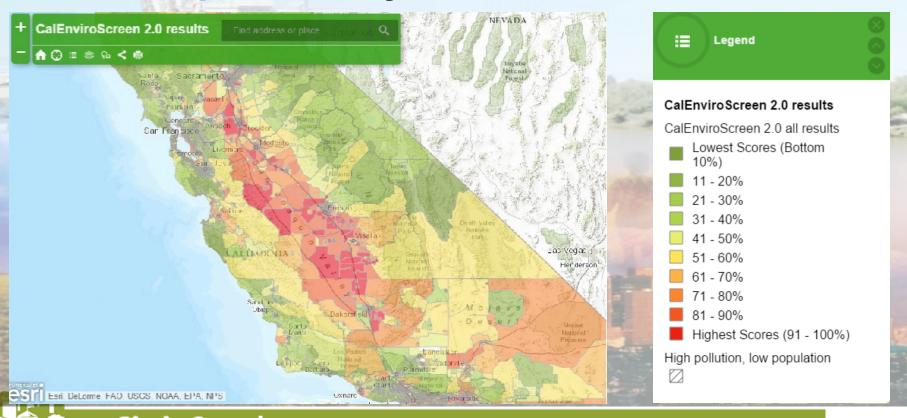




Esri, HERE, DeLarme, Intermap, USGS, NGA, USDA, EPA, NPS



## San Joaquin Valley





## CalEnviroScreen For CalFire Grants

California Department of Forestry and Fire Protection (CAL FIRE) set aside funds for grants focusing on "Green Innovations" Urban Forestry and/or Urban Greening Project to further reduce GHG reductions.

Use CalEnviroScreen to determine prospective project eligibility.

Prospective project location must have at least 1 census tract this is designated as a disadvantage community (Top 25% Census Tract).

A grant applicant with many census tracts in the Top 25% will be more competitive for CalFire Grants.



